

08/04/09 - Doddridge County

The Doddridge County Commission has officially acted on these road names presented for consideration by the Doddridge County Addressing Coordinator July 21st, 2009. Under the authority of West Virginia Code Articles 7-1-3 and 7-1-3cc and consistent with West Virginia Code Article 24E-1-1 et seq., the Doddridge County Commission has officially amended the following road names to assure uniform, non duplicative conversion of all roads to city style addressing.

A private road off County Route 58 Indian Fork Rd.; to the first road on the left past County Route 60 Roberts Fork Rd. (39.17238" X 80.63483") and proceeding continuously to its termination (39.17354" X 80.62877);

WALNUT COVE LANE

07/21/09 - Doddridge County

The following Road name recommendations were presented to the Doddridge County Commission for consideration. The County Commission will act officially on these recommendations at their next regularly scheduled commission meeting.

A private road off County Route 58 Indian Fork Rd.; to the first road on the left past County Route 60 Roberts Fork Rd. (39.17238" X 80.63483") and proceeding continuously to its termination (39.17354" X 80.62877):

WALNUT COVE LANE

06/16/09 - Doddridge County

The Doddridge County Commission has officially acted on these road names presented for consideration by the Doddridge County Addressing Coordinator May 26th and June 2nd, 2009. Under the authority of West Virginia Code Articles 7-1-3 and 7-1-3cc and consistent with West Virginia Code Article 24E-1-1 et seq., the Doddridge County Commission has officially amended the following road names to assure uniform, non duplicative conversion of all roads to city style addressing.

A county road off County Route 25 Meathouse Fork Rd.; to the second road on the right previously known as County Route 58 Indian Fork Run (39.28404" X 80.79908") and proceeding continuously to its termination (39.28122" X 80.79505);

INDIAN FORK RD

A private road off of County Route 50/30 Doe Run; to the first road on the right past County Route 50/7 Preachers Run (39.28404" X 80.79908") and proceeding continuously to its termination (39.28122" X 80.79505);

JACOS PAINTBALL DRIVE

6/11/2010 1 of 46 Pages



06/02/09 - Doddridge County

The following Road name recommendations were presented to the Doddridge County Commission for consideration. The County Commission will act officially on these recommendations at their next regularly scheduled commission meeting.

A county road off County Route 25 Meathouse Fork Rd.; to the second road on the right previously known as County Route 58 Indian Fork Run (39.28404" X 80.79908") and proceeding continuously to its termination (39.28122" X 80.79505);

INDIAN FORK RD

05/26/09 - Doddridge County

The following Road name recommendations were presented to the Doddridge County Commission for consideration. The County Commission will act officially on these recommendations at their next regularly scheduled commission meeting.

A private road off of County Route 50/30 Doe Run; to the first road on the right past County Route 50/7 Preachers Run (39.28404" X 80.79908") and proceeding continuously to its termination (39.28122" X 80.79505);

JACOS PAINTBALL DRIVE

01/05/09 - Doddridge County

The Doddridge County Commission has officially acted on these road names presented for consideration by the Doddridge County Addressing Coordinator December 8th, 2008. Under the authority of West Virginia Code Articles 7-1-3 and 7-1-3cc and consistent with West Virginia Code Article 24E-1-1 et seq., the Doddridge County Commission has officially amended the following road names to assure uniform, non duplicative conversion of all roads to city style addressing.

A private road off US 50 to the first road on the left off of County Route 26 Long Run Rd. (39.27529" X 80.89311") and proceeding continuously to its termination. (39.27527" X 80.89397") CORBETT DRIVE

6/11/2010 2 of 46 Pages



A private road off US 50 to County Route 50/30 Northwest Turnpike to the first road on the right.(39.27516" X 80.89449") and proceeding continuously to its termination. (39.27536" X 80.8954") OMEGA DRIVE

12/16/08 - Doddridge County

The following Road name recommendations were presented to the Doddridge County Commission for consideration. The County Commission will act officially on these recommendations at their next regularly scheduled commission meeting.

A private road off US 50 to the first road on the left off of County Route 26 Long Run Rd. (39.27529" X 80.89311") and proceeding continuously to its termination. (39.27527" X 80.89397") CORBETT DRIVE

A private road off US 50 to County Route 50/30 Northwest Turnpike to the first road on the right.(39.27516" X 80.89449") and proceeding continuously to its termination. (39.27536" X 80.8954") OMEGA DRIVE

12/8/08 - Doddridge County

The Doddridge County Commission has officially acted on these road names presented for consideration by the Doddridge County Addressing Coordinator December 8th, 2008. Under the authority of West Virginia Code Articles 7-1-3 and 7-1-3cc and consistent with West Virginia Code Article 24E-1-1 et seq., the Doddridge County Commission has officially amended the following road names to assure uniform, non duplicative conversion of all roads to city style addressing.

A private road off County Route 50/10 Englands Run Rd. to the first road on the left (39.28839" X 80.71435") and proceeding continuously to its termination. (39.29033" X 80.71329") BLACK CHERRY DRIVE

A private road off County Route 3 Big Flint to the second road on the right past County Route 5 Rock Run now known as UNNAMED 60 (39.37005" X 80.71987") and proceeding continuously to its termination. (39.36998" X 80.71921")

DOVE LANE

A private road off County Route 30 Morgans Run to the first road on the left past County Route 20/5 Dogwood Lane now known as UNNAMED 100 (39.31443" X 80.69124") and proceeding continuously to its termination. (39.31522" X 80.69289")

6/11/2010 3 of 46 Pages

VISTA DORO



11/20/08 - Doddridge County

The Doddridge County Commission has officially acted on these road names presented for consideration by the Doddridge County Addressing Coordinator November 20th, 2008. Under the authority of West Virginia Code Articles 7-1-3 and 7-1-3cc and consistent with West Virginia Code Article 24E-1-1 et seq., the Doddridge County Commission has officially amended the following road names to assure uniform, non duplicative conversion of all roads to city style addressing.

A private road off County Route 3 Big Flint Rd. to the first road on the left past County Route ¾ Bogg Run. (39.33971" X 80.67821") and proceeding continuously to its termination. (39.33858" X 80.67855") BLUE JAY LANE

A private road off of WV RT 23 N to County Route 5 Riggins Run Rd. to the first road on the left (39.38169" X 80.66899") and proceeding continuously to its termination. (39.38264" X 80.66641") BRANCH LANE

A private road off of County Route 55/8 Nazareth Farm Rd. to the first road on the right (39.36951" X 80.64077") and proceeding continuously to its termination. (39.36889" X 80.64196") CLEARVIEW DRIVE

A private road off of WV RT 23 N to the first road on the left past County Route 10 Pike Fork (39.39132" X 80.63479") and proceeding continuously to its termination. (39.39172" X 80.63502") EQUESTRIAN DRIVE

A private road off of WV RT 23 N to the first road on the right past County Route 9 Tarklin Rd. (39.32429" X 80.5802") proceeding continuously to its termination. (39.32413" X 80.57999") HARVEST DRIVE

A private road off of WV RT 23 N to the first road on the right past County Route 1 Beverlin Fork (39.39187" X 80.64127") proceeding continuously to its termination.(39.39231" X 80.64089") PLEASANT HILL ROAD

County Route 60 off of County Route 58 Indian Fork Rd. (39.17365" X 80.63736") now known as Cub Run proceeding continuously through the left fork and to the termination of County Route 60/1. (39.15117" X 80.64517")

ROBERTS FORK

A private road off of WV RT 23 N to County Route 55/18 Big Run to the first road on the left (39.33908" X 80.58495") and proceeding continuously to its termination. (39.33859" X 80.58569") WILDWOOD DRIVE

A private road off WV RT 23 N to the first road on the left past County Route 5 Riggins Run (39.39425" X 80.70162") and proceeding continuously to its termination. (39.39375" X 80.70176")

6/11/2010 4 of 46 Pages

The following Road name recommendations were presented to the Doddridge County Commission for consideration. The County Commission will act officially on these recommendations at their next regularly scheduled commission meeting.

A private road off County Route 50/10 Englands Run Rd. to the first road on the left (39.28839" X 80.71435") and proceeding continuously to its termination. (39.29033" X 80.71329"); BLACK CHERRY DRIVE

A private road off County Route 3 Big Flint to the second road on the right past County Route 5 Rock Run now known as UNNAMED 60 (39.37005" X 80.71987") and proceeding continuously to its termination. (39.36998" X 80.71921"); DOVE LANE

A private road off County Route 30 Morgans Run to the first road on the left past County Route 20/5 Dogwood Lane now known as UNNAMED 100 (39.31443" X 80.69124") and proceeding continuously to its termination. (39.31522" X 80.69289"); VISTA DORO

10/07/08 - Doddridge County

The following Road name recommendations were presented to the Doddridge County Commission for consideration. The County Commission will act officially on these recommendations at their next regularly scheduled commission meeting.

A private road off County Route 3 Big Flint Rd. to the first road on the left past County Route ¾ Bogg Run. (39.33971" X 80.67821") and proceeding continuously to its termination. (39.33858" X 80.67855") BLUE JAY LANE

A private road off of WV RT 23 N to County Route 5 Riggins Run Rd. to the first road on the left (39.38169" X 80.66899") and proceeding continuously to its termination. (39.38264" X 80.66641") BRANCH LANE

A private road off of County Route 55/8 Nazareth Farm Rd. to the first road on the right (39.36951" X 80.64077") and proceeding continuously to its termination. (39.36889" X 80.64196") CLEARVIEW DRIVE

A private road off of WV RT 23 N to the first road on the left past County Route 10 Pike Fork (39.39132" X 80.63479") and proceeding continuously to its termination. (39.39172" X 80.63502") EOUESTRIAN DRIVE

6/11/2010 5 of 46 Pages



A private road off of WV RT 23 N to the first road on the right past County Route 9 Tarklin Rd. (39.32429" X 80.5802") proceeding continuously to its termination. (39.32413" X 80.57999") HARVEST DRIVE

A private road off of WV RT 23 N to the first road on the right past County Route 1 Beverlin Fork (39.39187" X 80.64127") proceeding continuously to its termination.(39.39231" X 80.64089") PLEASANT HILL ROAD

County Route 60 off of County Route 58 Indian Fork Rd. (39.17365" X 80.63736") now known as Cub Run proceeding continuously through the left fork and to the termination of County Route 60/1. (39.15117" X 80.64517")

ROBERTS FORK

A private road off of WV RT 23 N to County Route 55/18 Big Run to the first road on the left (39.33908" X 80.58495") and proceeding continuously to its termination. (39.33859" X 80.58569") WILDWOOD DRIVE

A private road off WV RT 23 N to the first road on the left past County Route 5 Riggins Run (39.39425" X 80.70162") and proceeding continuously to its termination. (39.39375" X 80.70176") WINE LANE

09/02/08 - Doddridge County

The Doddridge County Commission has officially acted on these road names presented for consideration by the Doddridge County Addressing Coordinator September 2nd, 2008. Under the authority of West Virginia Code Articles 7-1-3 and 7-1-3cc and consistent with West Virginia Code Article 24E-1-1 et seq., the Doddridge County Commission has officially amended the following road names to assure uniform, non duplicative conversion of all roads to city style addressing.

A private road off WV RT 23 N to the third road on the right past County Route 16 Skelton Run (39.36024" X 80.58463") temporarily known as UNNAMED 95 and proceeding continuously to its termination. (39.36205" X 80.58196")

BARRS LANE

A private road off WV RT 23 N to County Route 7 Big Battle Run to the second road on the right (39.37068" X 80.62114") temporarily known as UNNAMED 62 and proceeding continuously to its termination. (39.37044" X 80.62138")

BUTTERFLY LANE

A private road off WV RT 23 N to the first road on the left past County Route 1 Beverlin Fork (39.39559" X 80.64468") temporarily known as UNNAMED 34 and proceeding continuously to its termination. (39.39528" X 80.64573")

6/11/2010 6 of 46 Pages



HOMER LEE DRIVE

A private road off County Route 11 Arnolds Creek Rd. to the fourth road on the right (39.2382" X 80.8161") temporarily known as UNNAMED 70 and proceeding continuously to its termination. (39.23823" X 80.8178")

RETREAT LANE

A private road off County Route 8 Sycamore Fork to the second road on the right (39.40482" X 80.56577") temporarily known as UNNAMED 56 and proceeding continuously to its termination. (39.4037" X 80.5657")

SOGGY BOTTOM LANE

08/19/08 - Doddridge County

The Doddridge County Commission has officially acted on these road names presented for consideration by the Doddridge County Addressing Coordinator August 19th, 2008. Under the authority of West Virginia Code Articles 7-1-3 and 7-1-3cc and consistent with West Virginia Code Article 24E-1-1 et seq., the Doddridge County Commission has officially amended the following road names to assure uniform, non duplicative conversion of all roads to city style addressing.

A private road off County Route 17 Greenbrier Rd. to the first road on the right past County Route 15 Miletus Rd. (39.24792" X 80.5916") temporarily known as UNNAMED 75 and proceeding continuously to its termination. (39.24651" X 80.59195");

CLARK FARM DRIVE

A private road off County Route 46/2 Meadowview Rd. to the first road on the right (39.21643" X 80.59291") temporarily known as UNNAMED 83 and proceeding continuously to its termination. (39.21574" X 80.59332");

EVERGREEN DRIVE

A private road off County Route 22 Chipps Run to the first road on the left (39.3449" X 80.77572") temporarily known as ZULU RD. and proceeding continuously to its termination. (39.34631" X 80.77906");

FELIX DRIVE

A private road off County Route 7 Big Battle to County Route 55/20 Honeysuckle Rd. to the first road on the left past County Route 55/21 Woodmar Drive (39.33559" X 80.6109") temporarily known as UNNAMED 51 and proceeding continuously to its termination. (39.33631" X 80.60943"); HAYES DRIVE

A private road off County Route 8 Sycamore Fork to the first road on the right (39.4025" X 80.57163") temporarily known as UNNAMED 54 and proceeding continuously to its termination. (39.40144" X 80.57061");

6/11/2010 7 of 46 Pages



HIDDEN CABIN LANE

A private road off County Route 38 Long Run Rd. to the first road on the right past County Route 38/1 Crimson Church Rd. (39.27232" X 80.64031") temporarily known as UNNAMED 20 and proceeding continuously to its termination. (39.27131" X 80.63874");

HIDE AWAY LANE

A private road off County Route 15 Miletus Rd. to County Route 48 Big Isaac Rd. to the first road on the left (39.22832" X 80.58598") temporarily known as UNNAMED 80 and proceeding continuously to its termination. (39.22951" X 80.5857");

HILL TOP LANE

A private road off County Route 9 Tarklin Rd. to the first road on the right (39.30336" X 80.60795") temporarily known as UNNAMED 97 and proceeding continuously to its termination. (39.30341" X 80.60769");

LAVENDER DRIVE

A private road off County Route 2 Talkington Fork to the first road on the right (39.40891" X 80.58873") temporarily known as UNNAMED 32 and proceeding continuously to its termination. (39.40802" X 80.58762");

LODGE LANE

A private road off WV RT 23 N to the second road on the right past County Route 9 Tarklin Rd. (39.32705" X 80.57938") temporarily known as UNNAMED 94 and proceeding continuously to its termination. (39.32672" X 80.57911");

O AND E DRIVE

A private road off County Route 26 Long Run Rd. to County Route 26/5 Todd Hollow to the first road on the left (39.29023" X 80.86993") temporarily known as UNNAMED 99 and proceeding continuously to its termination. (39.29055" X 80.7101");

PAYNE LANE

08/05/08 - Doddridge County

The Doddridge County Commission has officially acted on these road names presented for consideration by the Doddridge County Addressing CoordinatorAugust 5th, 2008. Under the authority of West Virginia Code Articles 7-1-3 and 7-1-3cc and consistent with West Virginia Code Article 24E-1-1 et seq., the Doddridge County Commission has officially amended the following road names to assure uniform, non duplicative conversion of all roads to city style addressing.

A private road off WV RT 23 N to County Route 5 Riggins Run to the first road on the right (39.3889" X 80.67922") temporarily known as UNNAMED 39 and proceeding continuously to its termination. (39.8834" X 80.68011");

6/11/2010 8 of 46 Pages



BLESSING LANE

WINLAND LANE

A private road off County Route 7 Big Battle Run to County Route 55/20 Honeysuckle Rd.; to first road on the right. (39.33135" X 80.60789") temporarily known as UNNAMED 50 and proceeding continuously to its termination.(39.33184" X 80.60962"); LIL RASCALS LANE

A private road off WV RT 23 N to the first road on the left past County Route 9 Tarklin Rd. (39.31417" X 80.59036") temporarily known as UNNAMED 92 and proceeding continuously to its termination. (39.31493" X 80.59215");

07/23/08 - Doddridge County

The Doddridge County Commission has officially acted on Road Name Amendment presented for consideration by the Doddridge County Addressing Coordinator July 23rd, 2008. Under the authority of West Virginia Code Articles 7-1-3 and 7-1-3cc and consistent with West Virginia Code Article 24E-1-1 et seq., the Doddridge County Commission has officially amended the following road names to assure uniform, non duplicative conversion of all roads to city style addressing.

A private road off US 50 to County Route 3 Big Flint to County Route 5 Riggins Run to the first road on the left (39.35416" X 80.68891") temporarily known as UNNAMED 98 and proceeding continuously to its termination. (39.35417" X 80.68973");

ALMOST HEAVEN DRIVE

A private road off US 50 to County Route 15 Salem Long Run Rd. to County Route 17 Greenbrier Rd. to the first road on the right past County Route 17/3 Perkins Hollow (39.24645" X 80.5835") temporarily known as UNNAMED 76 and proceeding continuously to its termination. (39.24383" X 80.58301"); BACKUS WALKER LANE

A private road off County Route 9 Tarklin Rd. to the second road on the right (39.31145" X 80.59332") temporarily known as OSCAR RD. and proceeding continuously to its termination. (39.3108" X 80.59337");

BASS LANE

A private road off WV RT 23 N to County Route 8 Sycamore Fork to the first road on the left (39.4027" X 80.57055") temporarily known as UNNAMED 55 and proceeding continuously to its termination. (39.40327" X 80.57054");

HUTSON LANE

A private road off County Route 55/3 Elk Lick Run to the first road on the right (39.40388" X 80.71433") temporarily known as UNNAMED 21 and proceeding continuously to its termination. (39.40404" X 80.71383");

6/11/2010 9 of 46 Pages



MCKENZIE LANE

A private road off US 50 to County Route 3 Big Flint to the second road on the left past County Route 3/4 Bogg Run (39.34009" X 80.68873") temporarily known as UNNAMED 86 and proceeding continuously to its termination. (39.33887" X 80.68832");

MCMILLAN FARM ROAD

A private road off County Route 48 Big Isaac Rd. to the first road on the left past County Route 48/3 Hickman Hollow (39.20744" X 80.55529") temporarily known as UNNAMED 81 and proceeding continuously to its termination. (39.2075" X 80.55397"); MONAS WAY

A private road off County Route 25 Big Isaac Rd. to the first road on the left past County Route 25/14 Hog Hollow (39.20734" X 80.5291") temporarily known as UNNAMED 82 and proceeding continuously to its termination. (39.20903" X 80.5296");

POTTS DRIVEWAY

The following Road name recommendations were presented to the Doddridge County Commission for consideration. The County Commission will act officially on these recommendations at their next regularly scheduled commission meeting.

A private road off WV RT 23 N to the third road on the right past County Route 16 Skelton Run (39.36024" X 80.58463") temporarily known as UNNAMED 95 and proceeding continuously to its termination. (39.36205" X 80.58196");

BARBERRY LANE

A private road off County Route 17 Greenbrier Rd. to the first road on the right past County Route 15 Miletus Rd. (39.24792" X 80.5916") temporarily known as UNNAMED 75 and proceeding continuously to its termination. (39.24651" X 80.59195");

CLARK FARM DRIVE

A private road off County Route 46/2 Meadowview Rd. to the first road on the right (39.21643" X 80.59291") temporarily known as UNNAMED 83 and proceeding continuously to its termination. (39.21574" X 80.59332");

EVERGREEN DRIVE

A private road off County Route 22 Chipps Run to the first road on the left (39.3449" X 80.77572") temporarily known as ZULU RD. and proceeding continuously to its termination. (39.34631" X 80.77906");

FELIX DRIVE

A private road off County Route 8 Sycamore Fork to the second road on the right (39.40482" X 80.56577") temporarily known as UNNAMED 56 and proceeding continuously to its termination. (39.4037" X 80.5657");

6/11/2010 10 of 46



HARDY LANE

A private road off County Route 7 Big Battle to County Route 55/20 Honeysuckle Rd. to the first road on the left past County Route 55/21 Woodmar Drive (39.33559" X 80.6109") temporarily known as UNNAMED 51 and proceeding continuously to its termination. (39.33631" X 80.60943"); HAYES DRIVE

A private road off County Route 8 Sycamore Fork to the first road on the right (39.4025" X 80.57163") temporarily known as UNNAMED 54 and proceeding continuously to its termination. (39.40144" X 80.57061");

HIDDEN CABIN LANE

A private road off County Route 38 Long Run Rd. to the first road on the right past County Route 38/1 Crimson Church Rd. (39.27232" X 80.64031") temporarily known as UNNAMED 20 and proceeding continuously to its termination. (39.27131" X 80.63874");

HIDE AWAY LANE

A private road off County Route 15 Miletus Rd. to County Route 48 Big Isaac Rd. to the first road on the left (39.22832" X 80.58598") temporarily known as UNNAMED 80 and proceeding continuously to its termination. (39.22951" X 80.5857");

HILL TOP LANE

A private road off County Route 9 Tarklin Rd. to the first road on the right (39.30336" X 80.60795") temporarily known as UNNAMED 97 and proceeding continuously to its termination. (39.30341" X 80.60769");

LAVENDER DRIVE

A private road off County Route 2 Talkington Fork to the first road on the right (39.40891" X 80.58873") temporarily known as UNNAMED 32 and proceeding continuously to its termination. (39.40802" X 80.58762");

LODGE LANE

A private road off WV RT 23 N to the second road on the right past County Route 9 Tarklin Rd. (39.32705" X 80.57938") temporarily known as UNNAMED 94 and proceeding continuously to its termination. (39.32672" X 80.57911");

O AND E DRIVE

A private road off County Route 26 Long Run Rd. to County Route 26/5 Todd Hollow to the first road on the left (39.29023" X 80.86993") temporarily known as UNNAMED 99 and proceeding continuously to its termination. (39.29055" X 80.7101");

PAYNE LANE

6/11/2010 11 of 46



07/08/08 - Doddridge County

The following Road name recommendations were presented to the Doddridge County Commission for consideration. The County Commission will act officially on these recommendations at their next regularly scheduled commission meeting.

A private road off US 50 to County Route 3 Big Flint to County Route 5 Riggins Run to the first road on the left (39.35416" X 80.68891") temporarily known as UNNAMED 98 and proceeding continuously to its termination. (39.35417" X 80.68973")

ALMOST HEAVEN DRIVE

A private road off US 50 to County Route 15 Salem Long Run Rd. to County Route 17 Greenbrier Rd. to the first road on the right past County Route 17/3 Perkins Hollow (39.24645" X 80.5835") temporarily known as UNNAMED 76 and proceeding continuously to its termination. (39.24383" X 80.58301") BACKUS WALKER LANE

A private road off County Route 9 Tarklin Rd. to the second road on the right (39.31145" X 80.59332") temporarily known as OSCAR RD. and proceeding continuously to its termination. (39.3108" X 80.59337")

BASS LANE

A private road off WV RT 23 N to County Route 8 Sycamore Fork to the first road on the left (39.4027" X 80.57055") temporarily known as UNNAMED 55 and proceeding continuously to its termination. (39.40327" X 80.57054")

HUTSON LANE

A private road off County Route 55/3 Elk Lick Run to the first road on the right (39.40388" X 80.71433") temporarily known as UNNAMED 21 and proceeding continuously to its termination. (39.40404" X 80.71383")

MCKENZIE LANE

A private road off US 50 to County Route 3 Big Flint to the second road on the left past County Route 3/4 Bogg Run (39.34009" X 80.68873") temporarily known as UNNAMED 86 and proceeding continuously to its termination. (39.33887" X 80.68832")

MCMILLAN FARM ROAD

A private road off County Route 48 Big Isaac Rd. to the first road on the left past County Route 48/3 Hickman Hollow (39.20744" X 80.55529") temporarily known as UNNAMED 81 and proceeding continuously to its termination. (39.2075" X 80.55397") MONAS WAY

A private road off County Route 25 Big Isaac Rd. to the first road on the left past County Route 25/14 Hog Hollow (39.20734" X 80.5291") temporarily known as UNNAMED 82 and proceeding continuously to its termination. (39.20903" X 80.5296")

6/11/2010 12 of 46

The Doddridge County Commission has officially acted on Road Name Amendment presented for consideration by the Doddridge County Addressing Coordinator July 8th, 2008. Under the authority of West Virginia Code Articles 7-1-3 and 7-1-3cc and consistent with West Virginia Code Article 24E-1-1 et seq., the Doddridge County Commission has officially amended the following road to assure uniform, non duplicative conversion of all roads to city style addressing.

A private road off County Route 3 Big Flint to the first road on the right past County Route 5 Rock Run Rd. (39.35624" X 80.71138") temporarily known as UNNAMED 59 and proceeding continuously to its termination (39.35547" X 80.70994")

APPIE WAY

A private road off County Route 3 Big Flint to the first road on the left past County Route 3/7 Gaskins Hollow Rd. (39.31769" X 80.62975") temporarily known as UNNAMED 96 and proceeding continuously to its termination (39.31975" X 80.63233")

ASH MOBILE HOME PARK

A private road off WV RT 23 N to the first road on the left past County Route 55/3 Elk Lick Run (39.39927" X 80.72652") temporarily known as UNNAMED 37 and proceeding continuously to its termination (39.39772" X 80.72729")

BARNHOUSE LANE

A private road off WV RT 23 N to the first road on the left past County Route 16 Skelton Run (39.35985" X 80.58425") temporarily known as UNNAMED 29 and proceeding continuously to its termination (39.35873" X 80.58609")

CURREY FARM ROAD

A private road off County Route 3 Big Flint to the first road on the left past County Route 3/5 Tates Run (39.33301" X 80.66236") temporarily known as UNNAMED 57 and proceeding continuously to its termination (39.33219" X 80.66245")

EDGEWORTH LANE

A private road off County Route 9 Tarklin Rd. to the second road on the right (39.31145" X 80.59332") temporarily known as OSCAR RD. and proceeding continuously to its termination (39.3108" X 80.59337")

FLANIGAN ROAD

A private road off WV RT 23 N to the first road on the left past County Route 12 Ralphs Run (39.40044" X 80.7155") temporarily known as UNNAMED 36 and proceeding continuously to its termination (39.39975" X 80.71592")

LEGACY LANE

6/11/2010 13 of 46



A private road off County Route 50/69 Armstrong Ave. to the first road on the right (39.28244" X 80.73326") temporarily known as UNNAMED 91 and proceeding continuously to its termination (39.28171" X 80.73406")

MCKINNEY LANE

A private road off WV RT 23 N to the first road on the left past County Route 55/10 Round Bottom (39.37852" X 80.61211") temporarily known as UNNAMED 49 and proceeding continuously to its termination (39.37737" X 80.61275")

PIGS DRIVE

A private road off WV RT 23 N to County Route 4/2 Brushy Creek Rd. to the first road on the left (39.42263" X 80.65772") temporarily known as UNNAMED 43 and proceeding continuously to its termination (39.42347" X 80.65804")

RICKS DRIVE

A private road off WV RT 18 S to the first road on the left past County Route 29 Saint Clara Rd. (39.14063" X 80.72385") temporarily known as UNNAMED 23 and proceeding continuously to its termination (39.14025" X 80.72335")

SMITTYS LANE

A private road off County Route 4 Broad Run to the first road on the right (39.41171" X 80.65948") temporarily known as JULIET RD. and proceeding continuously to its termination (39.41042" X 80.65721")

WHIPPOORWILL LANE

06/17/08 - Doddridge County

The following Road name recommendations were presented to the Doddridge County Commission for consideration. The County Commission will act officially on these recommendations at their next regularly scheduled commission meeting.

A private road off County Route 3 Big Flint to the first road on the right past County Route 5 Rock Run Rd. (39.35624" X 80.71138") temporarily known as UNNAMED 59 and proceeding continuously to its termination (39.35547" X 80.70994")

APPIE WAY

A private road off County Route 3 Big Flint to the first road on the left past County Route 3/7 Gaskins Hollow Rd. (39.31769" X 80.62975") temporarily known as UNNAMED 96 and proceeding continuously to its termination (39.31975" X 80.63233")

ASH MOBILE HOME PARK

6/11/2010 14 of 46



A private road off WV RT 23 N to the first road on the left past County Route 55/3 Elk Lick Run (39.39927" X 80.72652") temporarily known as UNNAMED 37 and proceeding continuously to its termination (39.39772" X 80.72729")

BARNHOUSE LANE

A private road off WV RT 23 N to the first road on the left past County Route 16 Skelton Run (39.35985" X 80.58425") temporarily known as UNNAMED 29 and proceeding continuously to its termination (39.35873" X 80.58609")

CURREY FARM ROAD

A private road off County Route 3 Big Flint to the first road on the left past County Route 3/5 Tates Run (39.33301" X 80.66236") temporarily known as UNNAMED 57 and proceeding continuously to its termination (39.33219" X 80.66245")

EDGEWORTH LANE

A private road off County Route 9 Tarklin Rd. to the second road on the right (39.31145" X 80.59332") temporarily known as OSCAR RD. and proceeding continuously to its termination (39.3108" X 80.59337")

FLANIGAN ROAD

A private road off WV RT 23 N to the first road on the left past County Route 12 Ralphs Run (39.40044" X 80.7155") temporarily known as UNNAMED 36 and proceeding continuously to its termination (39.39975" X 80.71592")

LEGACY LANE

A private road off County Route 50/69 Armstrong Ave. to the first road on the right (39.28244" X 80.73326") temporarily known as UNNAMED 91 and proceeding continuously to its termination (39.28171" X 80.73406")

MCKINNEY LANE

A private road off WV RT 23 N to the first road on the left past County Route 55/10 Round Bottom (39.37852" X 80.61211") temporarily known as UNNAMED 49 and proceeding continuously to its termination (39.37737" X 80.61275")

PIGS DRIVE

A private road off WV RT 23 N to County Route 4/2 Brushy Creek Rd. to the first road on the left (39.42263" X 80.65772") temporarily known as UNNAMED 43 and proceeding continuously to its termination (39.42347" X 80.65804")

RICKS DRIVE

A private road off WV RT 18 S to the first road on the left past County Route 29 Saint Clara Rd. (39.14063" X 80.72385") temporarily known as UNNAMED 23 and proceeding continuously to its termination (39.14025" X 80.72335")

SMITTYS LANE

6/11/2010 15 of 46



A private road off County Route 4 Broad Run to the first road on the right (39.41171" X 80.65948") temporarily known as JULIET RD. and proceeding continuously to its termination (39.41042" X 80.65721")

WHIPPOORWILL LANE

The Doddridge County Commission has officially acted on Road Name Amendment presented for consideration by the Doddridge County Addressing Coordinator June 17th, 2008. Under the authority of West Virginia Code Articles 7-1-3 and 7-1-3cc and consistent with West Virginia Code Article 24E-1-1 et seq., the Doddridge County Commission has officially amended the following road to assure uniform, non duplicative conversion of all roads to city style addressing.

A private road off County Route 50/3 Wilhelm Rd. to the second road on the left (39.27303" X 80.84403") temporarily known as UNNAMED 90 and proceeding continuously to its termination (39.27152" X 80.84474") REDBUD ROAD

A private road off WV RT 23 N to County Route 12 Ralphs Run to the first road on the right (39.38194" X 80.70108") temporarily known as UNNAMED 38 and proceeding continuously to its termination (39.37826" X 80.69975")

06/03/08 - Doddridge County

UNDERWOOD LANE

The following Road name recommendations were presented to the Doddridge County Commission for consideration. The County Commission will act officially on these recommendations at their next regularly scheduled commission meeting.

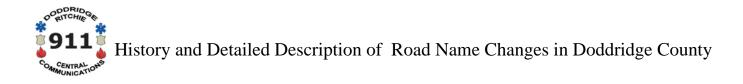
A private road off County Route 50/3 Wilhelm Rd. to the second road on the left (39.27303" X 80.84403") temporarily known as UNNAMED 90 and proceeding continuously to its termination (39.27152" X 80.84474");

REDBUD ROAD

A private road off WV RT 23 N to County Route 12 Ralphs Run to the first road on the right (39.38194" X 80.70108") temporarily known as UNNAMED 38 and proceeding continuously to its termination (39.37826" X 80.69975");

UNDERWOOD LANE

6/11/2010 16 of 46



05/20/08 - Doddridge County

The Doddridge County Commission has officially acted on Road Name Amendment presented for consideration by the Doddridge County Addressing Coordinator February 5th, 2008. Under the authority of West Virginia Code Articles 7-1-3 and 7-1-3cc and consistent with West Virginia Code Article 24E-1-1 et seq., the Doddridge County Commission has officially amended the following road to assure uniform, non duplicative conversion of all roads to city style addressing.

A private road off County Route 11 Central Station Rd. to the first road on the left (39.2824" X 80.81168") temporarily known as UNNAMED 85 and proceeding continuously to its termination (39.28328" X 80.81473");

SUBIE ACRES DRIVE

A private road off WV RT 18 N to the first road on the left past Tonkin Station Rd. (39.31249" X 80.78419") temporarily known as UNNAMED 24 and proceeding continuously to its termination (39.31165" X 80.78648");

DICK BLAKE DRIVE

05/06/08 - Doddridge County

The following Road name recommendations were presented to the Doddridge County Commission for consideration. The County Commission will act officially on these recommendations at their next regularly scheduled commission meeting.

A private road off County Route 11 Arnolds Creek Rd. to the third road on the right (39.25219" X 80.81284") temporarily known as UNNAMED 69 and proceeding continuously to its termination (39.25293" X 80.81299")

TURNER DRIVE

04/01/08 - Doddridge County

The Doddridge County Commission has officially acted on Road Name Amendment presented for consideration by the Doddridge County Addressing Coordinator February 5th, 2008. Under the authority of West Virginia Code Articles 7-1-3 and 7-1-3cc and consistent with West Virginia Code Article 24E-1-

6/11/2010 17 of 46



1 et seq., the Doddridge County Commission has officially amended the following road to assure uniform, non duplicative conversion of all roads to city style addressing.

A private road south off of US 50 and south on County Route 50/30 Sunnyside Rd. to County Route 21 Oxford Rd.; to County Route 21/1 Cabin Run Rd.; to the fourth road on right after County Route 19/5 Gains Rd. (39.23519" X 80.87476") temporarily known as UNNAMED 3 and proceeding continuously to its termination (39.23597" X 80.87452");

CHESTNUT DRIVE

A private road south off of US 50; To County Route 38 Long Run Rd to the first road on the left past County Route 38/1 Crimson Church Rd. (39.2766" X 80.63051") temporarily known as DRIVEWAY 2 and proceeding continuously to its termination (39.28714" X 80.62944"); CLOVER LANE

A private road south off of US 50 to County Route 11 Arnolds Creek Rd.; to the second road on the right (39.26088" X 80.80958") temporarily known as UNNAMED 68 and proceeding continuously to its termination (39.26093" X 80.81011");

CYPRESS LANE

A private road south off of US 50 on County Route 15 Salem Long Run Rd. to first road on the right on County Route 15/8 Straightup Rd. (39.27363" X 80.67651") temporarily known as KILO RD and proceeding continuously to its termination (39.27827" X 80.67785"); DUBLIN DRIVE

A private road north of US 50 off WV RT 23 N to County Route 7 Big Battle Run to the third road on the right (39.35901" X 80.62657") temporarily known as UNNAMED 46 and proceeding continuously to its termination (39.35906" X 80.62738");

EAGLE DRIVE

A private road north off of US 50 to County Route 50/30 Northwest Turnpike to County Route 26 Long Run Rd to the first road on the left off of County Route 50/2 Towner Rd. (39.27617" X 80.89261") temporarily known as CHARLIE RD and proceeding continuously to its termination (39.27572" X 80.89578");

FINCH LANE

A private road south off US 50 on County Route 11 Arnolds Creek to County Route 11/4 Punkin Center Rd; to the first road on right (39.26547" X 80.79882") temporarily known as UNNAMED 11 and proceeding continuously to its termination (39.26583" X 80.8"); HUMMINGBIRD DRIVE

A private road off WV RT 23 N to County Route 10/6 Church Hill Rd. to the first road on the left (39.38858" X 80.63449") temporarily known as DRIVEWAY 1 and proceeding continuously to its termination (39.3889" X 80.63405");

LACKEY LANE

6/11/2010 18 of 46



A private road south off of US 50 to County Route 11 Arnolds Creek Rd.; to the first road on the right (39.26178" X 80.80924") temporarily known as UNNAMED 65 and proceeding continuously to its termination (39.26179" X 80.80987");

LILAC LANE

A private road north of US 50 off WV RT 23 N; to County Route 55/1 Schutte Run Rd. to the first road on the left. (39.37576" X 80.58792") temporarily known as UNNAMED 61 and proceeding continuously to its termination (39.37609" X 80.58797");

PANSY LANE

A private road south off of US 50 and south on County Route 15 Miletus Rd.; to County Route 42 Buffalo Calf Rd.; to first road on left between County Route 15 Miletus Rd. and County Route 42/4 Hessin Rd (39.258" X 80.63251") temporarily known as LIMA RD and proceeding continuously to its termination (39.25767" X 80.62919");

PENNY LANE

A private road north off of US 50 on County Route 11 Central Station Rd.; to the first road on the right past County Route 11/8 Tunnel Hill Rd. (39.29553" X 80.81247") temporarily known as UNNAMED 18 and proceeding continuously to its termination (39.29616" X 80.81204"); PINEWOOD DRIVE

TINE WOOD DRIVE

A private road north off of US 50 and south on County Route 15 Miletus Rd. to County Route 15/5 Traugh Fork Rd.; to the second road on the left. (39.22924" X 80.5514") temporarily known as LOVE RD. and proceeding continuously to its termination (39.23659" X 80.5531"); POND VIEW ROAD

A private road south off of US 50 and south on County Route number 50/30 Sunnyside Rd. to County Route 21 Oxford Rd.; to County Route 21/1 Cabin Run Rd.; to the second road on right after County Route 19/5 Gains Rd (39.23602" X 80.87064") temporarily known as UNNAMED 1 and proceeding continuously to its termination (39.23638" X 80.87079");

A private road north off U.S. 50 on County Route 36 Central Station Rd.; to County Route 36/1 Ramseys Ridge; to the first road on the right (39.29206" X 80.83065") temporarily known as Unnamed 16 and proceeding continuously to its termination (39.29215" X 80.83123"); SPARROW LANE

A private road south off of US 50 and south on County Route 50/30 Sunnyside Rd. to County Route 21 Oxford Rd.; to County Route 21/1 Cabin Run Rd.; to the third road on right after County Route 19/5 Gains Rd (39.23533" X 80.87378") temporarily known as UNNAMED 2 and proceeding continuously to its termination (39.23587" X 80.87381");

SPRUCE DRIVE

RED OAK DRIVE

A private road north of US 50 to County Route 26 Long Run Rd.; to the first road on the right past County Route 26/4 Tire Shop Rd.(39.29696" X 80.85976") temporarily known as UNNAMED 66 and proceeding continuously to its termination (39.29704" X 80.85793");

6/11/2010 19 of 46

The following Road name recommendations were presented to the Doddridge County Commission for consideration. The County Commission will act officially on these recommendations at their next regularly scheduled commission meeting.

A private road off County Route 11 Central Station Rd. to the first road on the left (39.2824" X 80.81168") temporarily known as UNNAMED 85 and proceeding continuously to its termination (39.28328" X 80.81473");

SUBIE ACRES DRIVE

A private road off WV RT 18 N to the first road on the left past Tonkin Station Rd. (39.31249" X 80.78419") temporarily known as UNNAMED 24 and proceeding continuously to its termination (39.31165" X 80.78648");

DICK BLAKE DRIVE

03/04/08 - Doddridge County

The following Road name recommendations were presented to the Doddridge County Commission for consideration. The County Commission will act officially on these recommendations at their next regularly scheduled commission meeting.

A private road south off of U.S. 50 on WV RT 18 S to County Route 66 Little Buck Run; to the first road on the right temporarily known as ABLE RD. (39.12513" X 80.73997") and proceeding continuously to its termination (39.12356" X 80.74147");

CHELSEA LANE

A private road north of U.S. 50 off WV RT 23 N to the second road on the right past County Route 16 Skelton Run temporarily known as UNNAMED 28 (39.36004" X 80.5828") and proceeding continuously to its termination (39.36065" X 80.58214");

DEER DRIVE

A private road north off U.S. 50 to County Route 50/30 Northwest Turnpike to County Route 26 Long Run Rd; to the first road on the left past School St. temporarily known as UNNAMED 63 (39.27707" X 80.87728") and proceeding continuously to its termination (39.27782" X 80.87749"); GARNER ROAD

6/11/2010 20 of 46



A private road south off of U.S. 50 County Route 50/16 Snowbird Rd; to the first road on the right off of Fairview St. temporarily known as Unnamed 14 (39.28545" X 80.73121") and proceeding continuously to its termination (39.28465" X 80.73116")

HOLLY STREET

A private road south of U.S. 50 on WV RT 18 S to the first road on the left past County Route 18/13 Market Road temporarily known as Unnamed 22 (39.19684" X 80.69564") and proceeding continuously to its termination (39.19651" X 80.69423");

NEEDMORE ROAD

A private road north of U.S. 50 off WV RT 23 N to County Route 10 Pike Fork; to the first road on the right temporarily known as UNNAMED 53 (39.39055" X 80.59989") and proceeding continuously to its termination (39.39033" X 80.60047");

ROSE BUD LANE

A private road north of U.S. 50 off WV RT 23 N to County Route 7 Big Battle Run; to the first road on the right temporarily known as UNNAMED 45 (39.37358" X 80.62375") and proceeding continuously to its termination (39.373" X 80.6244");

ROYAL B LANE

02/05/08 - Doddridge County

The Doddridge County Commission has officially acted on Road Name Amendment presented for consideration by the Doddridge County Addressing Coordinator February 5th, 2008. Under the authority of West Virginia Code Articles 7-1-3 and 7-1-3cc and consistent with West Virginia Code Article 24E-1-1 et seq., the Doddridge County Commission has officially amended the following road to assure uniform, non duplicative conversion of all roads to city style addressing.

A private road south of U.S. 50 off WV RT 18 S to County Route 25 Meathouse Fork Rd. temporarily known as A-FRAME RD. (39.22341" X 80.68177") to the first road on the right before County Route 18/13 Market Rd. and proceeding continuously to its termination (39.2252" X 80.68486"); A FRAME ROAD

A private road north of U.S. 50 off WV RT 23 N to the first road on the right past County Route 16 Skelton Run

(39.36032" X 80.5799") temporarily known as UNNAMED 27 and proceeding continuously to its termination (39.36136" X 80.58031");

BARNES COURT

6/11/2010 21 of 46



A private road south off of U.S. 50 on County Route 10 Cabin Run Road to County Route 19 Joy Cabin Run Rd. to first road on the right temporarily known as UNNAMED 25 (39.23303" X 80.87879") and proceeding to its termination (39.23215" X 80.88175"); BRITTON LANE

A road south of U.S. 50 to Unnamed County Route 50/42 (39.27828" X 80.78669") temporarily known as BULLDOG DRIVE and proceeding continuously to its termination (39.27068" X 80.78507"); BULLDOG DRIVE

A private road north of U.S. 50 off WV RT 18 S to first road on the left past County Route 28 Nutters Fork temporarily known as EASY RD. (39.33306" X 80.80782") and proceeding continuously to its termination (39.33084" X 80.81506");

CEDAR LANE

A private road north off of U.S. 50 temporarily known as ROMEO RD. on County Route 26 Long Run Rd. to first road on the left (39.31282" X 80.85385") between County Route 26/1 Mudlick Rd. and County Route 11 Sam Cavins Rd. and proceeding to the its termination (39.31393" X 80.85565"); CHRISTIAN DRIVE

A private road north of County Route 50/30 Smithton Rd. to County Route 30/3 Jockey Camp Run to the first road on the right (39.30156" X 80.73135") temporarily known as UNNAMED 19 and proceeding continuously to its termination (39.30155" X 80.73027"); COFFEE AVENUE

A private road south off U.S. 50 and WV RT 18 S temporarily known as ALPHA RD. to County Route 13 Maxwell Ridge Rd. to first road on the right off County Route 13/4 Big Run Rd. (39.21569" X 80.76057") and proceeding continuously to its termination (39.21076" X 80.76667"); FRANKLIN LANE

A private road north of U.S. 50 off WV RT 18 N to the first road on the left off of County Route 28 Nutter Fork temporarily known as ECHO RD. (39.32817" X 80.80793") and proceeding continuously to its termination (39.33297" X 80.80577");

GABRIELS WAY

A private road north off of U.S. 50 to County Route 15 Miletus Rd. temporarily known as BAKER RD. to the first road on the left off of County Route 15/5 Traugh Fork Rd. (39.23609"X 80.56254") and proceeding continuously to its termination (39.23932" X 80.56345"); KEARNS ROAD

A private road north of U.S. 50 off WV RT 18 N to second road on the left past County Route 24 Slaughter Run Rd. temporarily known as UNNAMED 9 (39.33849" X 80.81465") and proceeding continuously to its termination (39.33617" X 80.82213"); KEYS BEND ROAD

6/11/2010 22 of 46



A private road south off US 50 to County Route 11 Arnolds Creek Road to County Route 11/4 Punkin Center Rd. to the third road on the right (39.26435" X 80.7983") temporarily known as UNNAMED 17 and proceeding to its termination (39.26191" X 80.79881");

LOG CABIN HILL ROAD

A private road south off of U.S. 50 on County Route 50/3 Wilhelm Run Rd. temporarily known as TANGO RD. (39.27451" X 80.84314") to the first road on the left and proceeding continuously to its termination (39.2718" X 80.84281");

M AND M HOLLOW

A private road north of U.S. 50 to County Route 34 Piggin Run Rd. to first road on the left past County Route 34/1 Martin Lane temporarily known as PAPA RD. (39.32289" X 80.7548") and proceeding continuously to its termination (39.32503" X 80.75445"); MAISEL LANE

A private road north of U.S. 50 to County Route 26 Long Run Rd. temporarily known as UNNAMED 4 (39.3235" X 80.83641") to the first road on the right before County Route 11 Sam Cavins Rd. and proceeding continuously to its termination (39.32293" X 80.83722"); SHEPHERDS RUN

A private road north of U.S. 50 to County Route 9 Tarklin Rd.; South on WV RT 23 N to the first road on the right.

(39.31217" X 80.59011") temporarily known as UNNAMED 27 and proceeding continuously to its termination (39.31025" X 80.58936"); SPORTSMANS DRIVE

A private road north of U.S. 50 off WV RT 23 N temporarily known as INDIA RD. (39.3819" X 80.61556") to second road on the left between County Route 55/10 Round Bottom Rd. and County Route 7 Big Battle Run Rd. and proceeding continuously to its termination (39.37747" X 80.62016"); STANLEY BENNETT HILL

A section of a county road north off of U.S. 50 temporarily known as UNNAMED 10 (39.27775" X 80.84201") on County Route 36 Wilhelm Run Rd. and proceeding to the Central Station limits (39.2875" X 80.83134")

STONE VALLEY ROAD

A private road south of U.S. 50 off WV RT 18 S to first road on the right past County Route 13 Snowbird Rd. temporarily known as UNNAMED 7 (39.26074" X 80.7201") and proceeding continuously to its termination (39.25851" X 80.72039")

TRAILS END DRIVE

A private road north off of U.S. 50 temporarily known as UNNAMED 6 (39.29184" X 80.81138") on County Route 11 Central Station Rd. to the third road on the left and proceeding continuously to its termination (39.29278" X 80.81101");

TRINITY LANE

6/11/2010 23 of 46



A private road north of U.S. 50 off County Route 50/30 Doe Run (39.292" X 80.78876") to the first road on the left now known as Batey Hollow and proceeding continuously to its termination (39.29337" X 80.79039");

TRIPLET HILL DRIVE

A private road off County Route 10 Cabin Run Road to first road on the left past County Route 19 Joy Cabin Run Road temporarily known as UNNAMED 8 (39.23482" X 80.88224") and proceeding to its termination (39.23437" X 80.88369")

WILLOW LANE

A private road north off U.S. 50 to County Route 11 Central Station Rd. temporarily known as UNNAMED 5 (39.28449" X 80.81192") to the first road on the left and proceeding continuously to its termination (39.28464" X 80.81274");

ZEROS LANE

The following Road name recommendations were presented to the Doddridge County Commission for consideration. The County Commission will act officially on these recommendations at their next regularly scheduled commission meeting.

A private road south off U.S. 50 on County Route 15 Miletus Rd. to County Route 15/5 Traugh Fork Rd ;to the first road on the left temporarily known as BAKER RD. (39.23601" X 80.56254") and proceeding continuously to its termination (39.24032" X 80.56364") DEVOL LANE

A private road north of U.S. 50 to County Route 26 Long Run Rd. to the first road on the right past County Route 26/3 Pat James Rd. temporarily known as UNNAMED 67 (39.31763" X 80.84503") and proceeding continuously to its termination (39.31748" X 80.84397") JENNY ROSE LANE

A private road north of U.S. 50 off WV RT 23 N to the second on the left past County Route 16 Skelton Run temporarily known as UNNAMED 30 (39.3632" X 80.58711") and proceeding continuously to its termination (39.36173" X 80.58907")

MELL ROY LANE

A private road south off U.S. 50 on County Route 11 Arnolds Creek to County Route 11/4 Punkin Center Rd; to the third road on the right temporarily known as UNNAMED 13 (39.23906" X 80.78461") and proceeding continuously to its termination (39.23993" X 80.78796")

TURKEY LICK ROAD

A private road north of U.S. 50 off WV RT 23 N to County Route 55/18 Big Run to the first road on the right temporarily known as UNNAMED 47 (39.33996" X 80.58075") and proceeding continuously to its termination (39.3408" X 80.58049")

WESTFALL HOLLOW ROAD

6/11/2010 24 of 46



01/15/08 - Doddridge County

The following Road name recommendations were presented to the Doddridge County Commission for consideration. The County Commission will act officially on these recommendations at their next regularly scheduled commission meeting.

A private road south of U.S. 50 off WV RT 18 S to County Route 25 Meathouse Fork Rd. temporarily known as A-FRAME RD. (39.22341" X 80.68177") to the first road on the right before County Route 18/13 Market Rd. and proceeding continuously to its termination (39.2252" X 80.68486"); A FRAME ROAD

A private road north of U.S. 50 off WV RT 23 N to the first road on the right past County Route 16 Skelton Run

 $(39.36032" \times 80.5799")$ temporarily known as UNNAMED 27 and proceeding continuously to its termination $(39.36136" \times 80.58031")$;

BARNES COURT

A private road south off of U.S. 50 on County Route 10 Cabin Run Road to County Route 19 Joy Cabin Run Rd. to first road on the right temporarily known as UNNAMED 25 (39.23303" X 80.87879") and proceeding to its termination (39.23215" X 80.88175"); BRITTON LANE

A road south of U.S. 50 to Unnamed County Route 50/42 (39.27828" X 80.78669") temporarily known as BULLDOG DRIVE and proceeding continuously to its termination (39.27068" X 80.78507"); BULLDOG DRIVE

A private road north of U.S. 50 off WV RT 18 S to first road on the left past County Route 28 Nutters Fork temporarily known as EASY RD. (39.33306" X 80.80782") and proceeding continuously to its termination (39.33084" X 80.81506"); CEDAR LANE

A private road north off of U.S. 50 temporarily known as ROMEO RD. on County Route 26 Long Run Rd. to first road on the left (39.31282" X 80.85385") between County Route 26/1 Mudlick Rd. and County Route 11 Sam Cavins Rd. and proceeding to the its termination (39.31393" X 80.85565"); CHRISTIAN DRIVE

A private road north of County Route 50/30 Smithton Rd. to County Route 30/3 Jockey Camp Run to the first road on the right (39.30156" X 80.73135") temporarily known as UNNAMED 19 and proceeding continuously to its termination (39.30155" X 80.73027"); COFFEE AVENUE

6/11/2010 25 of 46



A private road south off U.S. 50 and WV RT 18 S temporarily known as ALPHA RD. to County Route 13 Maxwell Ridge Rd. to first road on the right off County Route 13/4 Big Run Rd. (39.21569" X 80.76057") and proceeding continuously to its termination (39.21076" X 80.76667"); FRANKLIN LANE

A private road north of U.S. 50 off WV RT 18 N to the first road on the left off of County Route 28 Nutter Fork temporarily known as ECHO RD. (39.32817" X 80.80793") and proceeding continuously to its termination (39.33297" X 80.80577");

GABRIELS WAY

A private road north off of U.S. 50 to County Route 15 Miletus Rd. temporarily known as BAKER RD. to the first road on the left off of County Route 15/5 Traugh Fork Rd. (39.23609"X 80.56254") and proceeding continuously to its termination (39.23932" X 80.56345"); KEARNS ROAD

A private road north of U.S. 50 off WV RT 18 N to second road on the left past County Route 24 Slaughter Run Rd. temporarily known as UNNAMED 9 (39.33849" X 80.81465") and proceeding continuously to its termination (39.33617" X 80.82213"); KEYS BEND ROAD

A private road south off US 50 to County Route 11 Arnolds Creek Road to County Route 11/4 Punkin Center Rd. to the third road on the right (39.26435" X 80.7983") temporarily known as UNNAMED 17 and proceeding to its termination (39.26191" X 80.79881"); LOG CABIN HILL ROAD

A private road south off of U.S. 50 on County Route 50/3 Wilhelm Run Rd. temporarily known as TANGO RD. (39.27451" X 80.84314") to the first road on the left and proceeding continuously to its termination (39.2718" X 80.84281"); M AND M HOLLOW

A private road north of U.S. 50 to County Route 34 Piggin Run Rd. to first road on the left past County Route 34/1 Martin Lane temporarily known as PAPA RD. (39.32289" X 80.7548") and proceeding continuously to its termination (39.32503" X 80.75445"); MAISEL LANE

A private road north of U.S. 50 to County Route 26 Long Run Rd. temporarily known as UNNAMED 4 (39.3235" X 80.83641") to the first road on the right before County Route 11 Sam Cavins Rd. and proceeding continuously to its termination (39.32293" X 80.83722");

SHEPHERDS RUN

A private road north of U.S. 50 to County Route 9 Tarklin Rd.; South on WV RT 23 N to the first road on the right.

(39.31217" X 80.59011") temporarily known as UNNAMED 27 and proceeding continuously to its termination (39.31025" X 80.58936"); SPORTSMANS DRIVE

6/11/2010 26 of 46



A private road north of U.S. 50 off WV RT 23 N temporarily known as INDIA RD. (39.3819" X 80.61556") to second road on the left between County Route 55/10 Round Bottom Rd. and County Route 7 Big Battle Run Rd. and proceeding continuously to its termination (39.37747" X 80.62016"); STANLEY BENNETT HILL

A section of a county road north off of U.S. 50 temporarily known as UNNAMED 10 (39.27775" X 80.84201") on County Route 36 Wilhelm Run Rd. and proceeding to the Central Station limits (39.2875" X 80.83134")

STONE VALLEY ROAD

A private road south of U.S. 50 off WV RT 18 S to first road on the right past County Route 13 Snowbird Rd. temporarily known as UNNAMED 7 (39.26074" X 80.7201") and proceeding continuously to its termination (39.25851" X 80.72039")

TRAILS END DRIVE

A private road north off of U.S. 50 temporarily known as UNNAMED 6 (39.29184" X 80.81138") on County Route 11 Central Station Rd. to the third road on the left and proceeding continuously to its termination (39.29278" X 80.81101");

TRINITY LANE

A private road north of U.S. 50 off County Route 50/30 Doe Run (39.292" X 80.78876") to the first road on the left now known as Batey Hollow and proceeding continuously to its termination (39.29337" X 80.79039");

TRIPLET HILL DRIVE

A private road off County Route 10 Cabin Run Road to first road on the left past County Route 19 Joy Cabin Run Road temporarily known as UNNAMED 8 (39.23482" X 80.88224") and proceeding to its termination (39.23437" X 80.88369")

WILLOW LANE

A private road north off U.S. 50 to County Route 11 Central Station Rd. temporarily known as UNNAMED 5 (39.28449" X 80.81192") to the first road on the left and proceeding continuously to its termination (39.28464" X 80.81274");

ZEROS LANE

12/18/07 - Doddridge County

The Doddridge County Commission has officially acted on Road Name Amendment presented for consideration by the Doddridge County Addressing Coordinator December 4th, 2007. Under the authority of West Virginia Code Articles 7-1-3 and 7-1-3cc and consistent with West Virginia Code Article 24E-1-

6/11/2010 27 of 46



1 et seq., the Doddridge County Commission has officially amended the following road to assure uniform, non duplicative conversion of all roads to city style addressing.

A private road on County Route 30 Morgans Run Rd. (39.3195" X 80 .6897") to first road on the right past County Route 20/5 Dogwood Lane now known as Joe Boyd Lane and proceeding continuously to its termination (39.31959" X 80.68933");

JOE BOYD LANE

A private road north off US 50 to County Route 26 Long Run Rd. (39.32503" X 80 .8296") to first road on the left on Route 11 Sam Cavins Rd. now known as UNIFORM RD and proceeding continuously to its termination (39.32474" X 80.82506");

KELLEY JAMES LANE

A private road south off of US 50 on County Route 50/16 Snowbird Rd (39.28614" X 80 .73329") to first road on the right between US 50 and Fairview St. now known as MIKE ST and proceeding continuously to its termination (39.28608" X 80.73439");

LANDEN LANE

A private road south off US 50 on County Route 21/1 Cabin Run Rd. (39.23521" X 80 .87435") to second road on the left between County Route 19/5 Gains Rd. and County Route 52 Sugar Run Rd. now known as Bravo Rd and proceeding continuously to its termination (39.23388" X 80.87259"); WHITEHAIR LANE

A private road north off of U.S. 50 to second road on the left on County Route 11 Central Station Rd. between U.S. 50 and County Route 11/8 Tunnel Hill Rd; (39.29144" X 80.81173") and proceeding continuously to its termination (39.28996" X 80.81454")

CARATELLI DRIVE

A private road north off of U.S. 50 to the second road on the right between Lois Lane and County Route 26 Long Run Rd. temporarily known as Delta Rd. (39.27602" X 80 .86793") and proceeding continuously to its termination (39.28526" X 80.86494")

COOPERS RIDGE ROAD

A private road north of U.S. 50 on State Route 18 Middle Island Rd.; past County Route 24 Slaughter Run Rd. to the first road on the left (39.3385" X 80.81307") and proceeding continuously to its termination (39.33246" X 80.82136")

FAITH LANE

A private road north off of County Route 26 Long Run Rd. to third road on the left between County Route 36 Duckworth Rd. and County Route 26/5 Todd Hollow temporarily known as WHISKEY RD. (39.28782" X 80.86906") and proceeding continuously to its termination (39.2879" X 80.87124") HOLT ROAD

A private road north on County Route 26 Long Run Rd. to first road on right between County Route 26/1 Mudlick Rd. and County Route 11 Sam Cavins Rd. temporarily known as Victor Rd. (39.31385" X 80.85329") and proceeding continuously to its termination (39.31281" X 80.85272")

6/11/2010 28 of 46



MCCULLOUGH FARM DRIVE

A private road north off of U.S. 50 to second road on the left on County Route 11 Central Station Rd. between U.S. 50 and County Route 11/8 Tunnel Hill Rd. temporarily known as GOLF RD. (39.29144" X 80.81173") and proceeding continuously to its termination (39.28834" X 80.81597") PICHETTE DRIVE

A private road north off of U.S. 50 on County Route 26 Long Run Rd. to first road on the left between U.S. 50 and County Route 50/1 Yeager Run Rd. temporarily known as Mary Anna Dr. (39.27497" X 80.8956") and proceeding continuously to its termination (39.2732" X 80.89347") TAN ROAD

State Route 23 (previously known as McElroy Creek Road) beginning at the Harrison County Line (39.305667" X 80.584842") and proceeding continuously to the Tyler County Line (39.401267" X 80.730042")

WV RT. 23 NORTH

12/04/07 - Doddridge County

The following Road name recommendations were presented to the Doddridge County Commission for consideration. The County Commission will act officially on these recommendations at their next regularly scheduled commission meeting.

A private road north off of U.S. 50 to second road on the left on County Route 11 Central Station Rd. between U.S. 50 and County Route 11/8 Tunnel Hill Rd; (39.29144" X 80.81173") and proceeding continuously to its termination (39.28996" X 80.81454") CARATELLI DRIVE

A private road north off of U.S. 50 to the second road on the right between Lois Lane and County Route 26 Long Run Rd. temporarily known as Delta Rd. (39.27602" X 80 .86793") and proceeding continuously to its termination (39.28526" X 80.86494")

COOPERS RIDGE ROAD

A private road north of U.S. 50 on State Route 18 Middle Island Rd.; past County Route 24 Slaughter Run Rd. to the first road on the left (39.3385" X 80.81307") and proceeding continuously to its termination (39.33246" X 80.82136") FAITH LANE

A private road north off of County Route 26 Long Run Rd. to third road on the left between County Route 36 Duckworth Rd. and County Route 26/5 Todd Hollow temporarily known as WHISKEY RD. (39.28782" X 80.86906") and proceeding continuously to its termination (39.2879" X 80.87124") HOLT ROAD

6/11/2010 29 of 46



A private road north on County Route 26 Long Run Rd. to first road on right between County Route 26/1 Mudlick Rd. and County Route 11 Sam Cavins Rd. temporarily known as Victor Rd. (39.31385" X 80.85329") and proceeding continuously to its termination (39.31281" X 80.85272") MCCULLOUGH FARM DRIVE

A private road north off of U.S. 50 to second road on the left on County Route 11 Central Station Rd. between U.S. 50 and County Route 11/8 Tunnel Hill Rd. temporarily known as GOLF RD. (39.29144" X 80.81173") and proceeding continuously to its termination (39.28834" X 80.81597") PICHETTE DRIVE

A private road north off of U.S. 50 on County Route 26 Long Run Rd. to first road on the left between U.S. 50 and County Route 50/1 Yeager Run Rd. temporarily known as Mary Anna Dr. (39.27497" X 80.8956") and proceeding continuously to its termination (39.2732" X 80.89347") TAN ROAD

State Route 23 beginning at the Harrison County Line (39.305667" X 80.584842") and proceeding continuously to the Tyler County Line (39.401267" X 80.730042") WV RT. 23

The Doddridge County Commission has officially acted on Road Name Amendment presented for consideration by the Doddridge County Addressing Coordinator November 20th, 2007. Under the authority of West Virginia Code Articles 7-1-3 and 7-1-3cc and consistent with West Virginia Code Article 24E-1-1 et seq., the Doddridge County Commission has officially amended the following road to assure uniform, non duplicative conversion of all roads to city style addressing.

A private road off County Route 23 Oxford Rd. to County Route 21/1 Cabin Run Rd. to the first road on right (39.23591" X 80 .86746") proceeding continuously to its termination at (39.23994" X 80.86837") EMILY DRIVE

Beginning off of US 50 to West Union city limits on State Route 18 (39. 28773" X80.76844") to the city limits of West Union (39.2917" X 80 .77154") and proceeding continuously on State Route 18 (39.30263" X 80.77662") to its termination at the Tyler County line (39.35006" X 80.8168") WV ROUTE 18 NORTH

Beginning at the intersection of US 50 South on State Route 18 (39.28772" X 80 .76846") and proceeding continuously to its termination at the Gilmer County line (39.09979" X 80.74884") WV ROUTE 18 SOUTH

11/20/07 - Doddridge County

6/11/2010 30 of 46



The following Road name recommendations were presented to the Doddridge County Commission for consideration. The County Commission will act officially on these recommendations at their next regularly scheduled commission meeting.

A private road off County Route 23 Oxford Rd. to County Route 21/1 Cabin Run Rd. to the first road on right (39.23591" X 80 .86746") proceeding continuously to its termination at (39.23994" X 80.86837") EMILY DRIVE

Beginning off of US 50 to West Union city limits on State Route 18 (39. 28773" X80.76844") to the city limits of West Union (39.2917" X 80 .77154") and proceeding continuously on State Route 18 (39.30263" X 80.77662") to its termination at the Tyler County line (39.35006" X 80.8168") WV ROUTE 18 NORTH

Beginning at the intersection of US 50 South on State Route 18 (39.28772" X 80 .76846") and proceeding continuously to its termination at the Gilmer County line (39.09979" X 80.74884") WV ROUTE 18 SOUTH

The Doddridge County Commission has officially acted on Road Name Amendment presented for consideration by the Doddridge County Addressing Coordinator November 20th, 2007. Under the authority of West Virginia Code Articles 7-1-3 and 7-1-3cc and consistent with West Virginia Code Article 24E-1-1 et seq., the Doddridge County Commission has officially amended the following road to assure uniform, non duplicative conversion of all roads to city style addressing.

Beginning at intersection of West Virginia State Route 23 and County Route 1 continuing to intersection of County Route 1 and 2 and proceeding on County Route 1 to its termination at the Doddridge County line:

BEVERLIN FORK

Beginning off of West Virginia State Route 23 on County Route 1 proceeding onto County Route 2 at the intersection and proceeding continuously to its termination at the Doddridge County line; TALKINGTON FORK

11/6/07 - Doddridge County

The following Road name recommendations were presented to the Doddridge County Commission for consideration. The County Commission will act officially on these recommendations at their next regularly scheduled commission meeting.

6/11/2010 31 of 46



Beginning at intersection of West Virginia State Route 23 and County Route 1 continuing to intersection of County Route 1 and 2 and proceeding on County Route 1 to its termination at the Doddridge County line;

BEVERLIN FORK

Beginning off of West Virginia State Route 23 on County Route 1 proceeding onto County Route 2 at the intersection and proceeding continuously to its termination at the Doddridge County line; TALKINGTON FORK

10/01/07 - Doddridge County

The CCI Addressing Assistants continue to work on identifying and naming private drives that will need named (any road with 2 or more addressable structures), and are contacting the residents affected. They are also visiting in person some of these sites. They are also in the process of identifying and working with adjacent counties road name conflicts at/over county borders.

The Mapping and Addressing Office can now be contacted at 304-873-3550.

9/06/07 - Doddridge County

The CCI Addressing Assistants are working on identifying and naming private drives that will need named (any road with 2 or more addressable structures), and are contacting the residents affected. They are also in the process of identifying and working with adjacent counties road name conflicts at/over county borders.

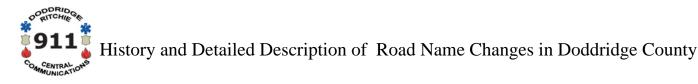
6/29/07 - Doddridge County

for our counties is still limited.

CCI has hired 2 part-time employees as Addressing Assistants, who have already finished entering the Leave Behind Cards and have started entering the Structure Identification forms, both of which were generated by Microdata before they were released as a contractor for the WVSAMB.

The WVSAMB GIS database has been released to some counties as virtually complete, however access

6/11/2010 32 of 46



5/5/07 - Doddridge County

The Michael J. Baker Company has still been progressing the conversion of the WVSAMB GIS database. CCI has been informed that we should be able to continue with addressing within 2 weeks. CCI has been in the process of hiring 2 new part-time employees who will be doing data entry into the system - the hiring process should be finished next week.

3/16/07 - Doddridge County

The WVSAMB and the Rahall Technical Institute along with the Michael J. Baker Company have been progressing steadily with the conversion of the WVSAMB state wide GIS database from a purely maintenance - only system to a complete suite of GIS database correction and update tools. The Counties have given access to the system for training purposes, but not not yet been given a date when it will be completely released for use.

CCI is still in the process of naming private roads within Doddridge County that need naming. All County and State roads have been named, and WV DOH has been in the process of changing some road signs.

11/16/06 - Doddridge County

The WVSAMB has reached agreement with Michael Baker, Jr. Inc. to help all counties complete the mapping and addressing projects. MicroData has released all information for the project to Michael Baker, Inc. and Baker has proceeded to interact with the Rahall Transportation Institute to re-engineer the maintenance software for the remaining work. Baker employees where to start contacting individual counties to provide the information and training to use the system on 11/15/06.

CCI is still in the process of naming private roads within Doddridge County that need naming. All County and State roads have been named, and WV DOH has been in the process of changing some road signs.

6/11/2010 33 of 46



6/1/06 - Doddridge County

The West Virginia Statewide Mapping and Addressing Board has released MicroData GIS as the Mapping contractor for the state wide mapping and addressing project, citing poor data and project delays.

The Board will announce at the July meeting the direction that the project will take.

5/12/06 - Doddridge County

The TEAM 2 data has been returned to MicroData GIS for further processing. Several private roads have been provisionally named so that the data could be returned within the time frame required by MicroData.

The Addressing Coordinator has provided no updates for April, 2006.

3/15/06 - Doddridge County

MicroData has delivered TEAM 2 (Town Emergency Addressing Management) to CCI. This program will be used to further confirm road names, as well as residents site locations, address's and phone numbers. Each phone number must be matched to a physical location.

CCI has one month to confirm all the items within TEAM 2, after which the data is handed back to MicroData for further processing. After MicroData finishes their work, the data will be sent to the United States Postal Service for their data matching. This should happen around November 2006.

The Addressing Coordinator has provided no updates for February, 2006.

1/4/06 - Doddridge County

Mr. Timothy Greenan has been appointed the Mapping and Addressing Coordinator for Both Doddridge and Ritchie County.

The Addressing Coordinator has provided no updates for January, 2006.

The Addressing Coordinator has provided no updates for December, 2005.

The Addressing Coordinator has provided no updates for November, 2005.

The Addressing Coordinator has provided no updates for September, 2005.

6/11/2010 34 of 46



The Addressing Coordinator has provided no updates for August, 2005.

The Addressing Coordinator has provided no updates for July, 2005.

6/9/05 - Doddridge County

The Doddridge County Commission has officially acted on Road Name Amendment presented for consideration by the Doddridge County Addressing Coordinator June 9, 2005. Under the authority of West Virginia Code Articles 7-1-3 and 7-1-3cc and consistent with West Virginia Code Article 24E-1-1 et seq., the Doddridge County Commission has officially amended the following road to assure uniform, non duplicative conversion of all roads to city style addressing.

A section of State Secondary Rt. 19 beginning off Oxford Road and proceeding continuously to the community of Joy at the intersection of State Secondary Rt. 21/1 Cabin Run. JOY CABIN RUN

Private road beginning off State Secondary Route 20 Blue Bird Lane. MURPHY HOLLOW ROAD

Private road beginning off State Secondary Route 20/4 Retriever Run Road. SWENTZEL FARM ROAD

Private road beginning off State Secondary Route 20/4 Retriever Run Road. BLAND HOLLOW ROAD

5/17/05 - Doddridge County

The Doddridge County Commission has officially acted on Road Name Amendment presented for consideration by the Doddridge County Addressing Coordinator May 3, 2005. Under the authority of West Virginia Code Articles 7-1-3 and 7-1-3cc and consistent with West Virginia Code Article 24E-1-1 et seq., the Doddridge County Commission has officially amended the following road to assure uniform, non duplicative conversion of all roads to city style addressing.

6/11/2010 35 of 46



State Secondary Rt. 19/01 formally Leeson Run (named recently Topper Jones Road) beginning off of State Secondary Rt. 19 Leeson Run Road proceeding to its termination. THERMANS LANE

The following road name recommendations were presented to the Doddridge County Commission on May 3, 2005 for consideration. The County Commission will act officially on these recommendations at their next regularly scheduled Commission Meeting.

A section of State Secondary Rt. 19 beginning off Oxford Road and proceeding continuously to the community of Joy at the intersection of State Secondary Rt. 21/1 Cabin Run. JOY CABIN RUN

Private road beginning off State Secondary Route 20 Blue Bird Lane. MURPHY HOLLOW ROAD

Private road beginning off State Secondary Route 20/4 Retriever Run Road. SWENTZEL FARM ROAD

Private road beginning off State Secondary Route 20/4 Retriever Run Road. BLAND HOLLOW ROAD

4/14/05 - Doddridge County

The Doddridge County Commission has officially acted on Road Name Amendment presented for consideration by the Doddridge County Addressing Coordinator April 7, 2005. Under the authority of West Virginia Code Articles 7-1-3 and 7-1-3cc and consistent with West Virginia Code Article 24E-1-1 et seq., the Doddridge County Commission has officially amended the following road to assure uniform, non duplicative conversion of all roads to city style addressing.

6/11/2010 36 of 46



State Secondary Rt. 20 formally part of left Fork Morgans Run beginning at the intersection of State Secondary Rt. 20/5 Dogwood Lane to the intersection of Sec Rt. 20/4. BLUEBIRD LANE

State Secondary Rt. 20/4 formally part of the left Fork Morgans Run beginning off State Secondary Rt. 20 and proceeding to its termination.

RETRIEVER RUN ROAD

State Secondary Rt. 50/69 beginning off State Secondary Rt. 50/16 Snowbird Road and proceeding to its termination.

ARMSTRONG AVENUE

Private road located off State Secondary Rt. 50/69 and proceeding to its termination. JAMES STREET

3/7/05 Doddridge County

The Doddridge County Commission has officially acted on Road Name Amendment presented for consideration by the Doddridge County Addressing Coordinator March 7, 2005. Under the authority of West Virginia Code Articles 7-1-3 and 7-1-3cc and consistent with West Virginia Code Article 24E-1-1 et seq., the Doddridge County Commission has officially amended the following road to assure uniform, non duplicative conversion of all roads to city style addressing.

State Secondary Route 50/31 beginning at State Secondary Rt. 50/30 Sunnyside Road (Greenwood) and proceeding to its termination.

ROCKET DRIVE

State Secondary Route 36/10 formally call Railroad Street beginning at State Secondary Rt. 36 Central Station Loop and proceeding to its termination.

DEPOT STREET

State Secondary Route 26/04 beginning State Secondary Rt. 26 Long Run Road and proceeding to its termination.

6/11/2010 37 of 46



TIRE SHOP ROAD

State Secondary Route 20/05 beginning State Secondary Rt. 20 Morgans Run and proceeding to its termination.

DOGWOOD LANE

State Secondary Route 38/01 beginning at State Secondary Rt. 38 Salem Long Run and proceeding to its termination.

CRIMSON CHURCH ROAD

State Secondary Route 11/02 formally Rock Run beginning at State Secondary Rt. 11 Sam Cavins Road and proceeding to its termination.

MARY HILEY HOLLOW

State Secondary Route 19/10 formally Long Run Road beginning at State Secondary Rt. 19 Groves Summers Road and proceeding to the intersection of State Secondary Rt. 52/3 and State Secondary Rt. 52/2.

PARADISE RIDGE ROAD

State Secondary Route 19/04 formally Cabin Run Road beginning at State Secondary Rt. 19 Sugar Run Road and proceeding to its termination.

CUNNINGHAM LANE

State Secondary Route 19/01 formally Leeson Run Road beginning at State Secondary Rt. 19 Leeson Run Road and proceeding to its termination.

TOPPER JONES ROAD

State Secondary Route 50/25 beginning at State Secondary Rt. 50/30 Smithton Road and proceeding to its termination.

OUTLET ROAD

State Secondary Route 50/21 beginning at State Secondary Rt. 50/16 Snowbird Road and proceeding to its termination.

FAIRVIEW STREET

State Secondary Route 50/33 beginning at State Secondary Rt. 50/25 Outlet Road and proceeding to State Secondary Rt. 50/48 Smithburg Walkway.

JACOBS LANE

State Secondary Route 50/48 beginning at State Secondary Rt. 50/33 Jacobs Lane and proceeding to State Secondary Rt. 50/12 Fairview Street.

SMITHBURG WALKWAY

State Secondary Route 50/22 beginning at us Route 50 and proceeding to its termination.

SPENCER LANE

6/11/2010 38 of 46



State Secondary Route 60/01 formally known as Roberts Fork beginning at intersection of State Secondary Rt. 60/02 Snowbird Road and proceeding to its termination. WAINE'S FARM ROAD

State Secondary Route 34/01 beginning at State Secondary Rt. 34 Piggin Run and proceeding to its termination.

MARTIN LANE

10/14/04 Doddridge County

The Doddridge County Addressing Coordinator presented the following road name recommendations to the Doddridge County Commission:

State Secondary Route 50/32 beginning off State Secondary Route 50/30 (Smithton Road) and proceeding continuously to its termination;

DAKOTA LANE

State Secondary Route 50/34 beginning off State Secondary Route 50/30 (Smithton Road) and proceeding continuously to its termination;

SWISHER LANE

A section of State Secondary Route 19 beginning at Oxford and proceeding continuously to the community of Joy at the intersection of State Secondary Route 21/1. This is a continuation of State Secondary Route 52;

SUGAR RUN

9/14/04 Doddridge County

The Doddridge County Commission has officially acted on Road Name recommendations presented for consideration by the Doddridge County Addressing Coordinator.

Under the authority of West Virginia Code Articles 7-1-3 and 7-1-3cc and consistent with West Virginia Code 24E-1-1 et seq., the Doddridge County Commission has officially named the following roads to assure uniform, non duplicative conversion of all roads to city style addressing.

6/11/2010 39 of 46

State Secondary Route 19/11 beginning off the Grove Summers Road-FREEDOM ROAD

6/14/04 - Doddridge County

The Doddridge County Addressing Coordinator presented the following road name recommendations to the Doddridge County Commission.

State Secondary Route 18/1 beginning off Diss Debar Road and proceeding to its termination. HOPE ROAD

A section of State Secondary Route 11 beginning off the Central Station Road and proceeding to the Long Run Road.

SAM CAVINS ROAD

The Doddridge County Commission will act officially on the above recommendations at their next regularly scheduled meeting.

Under the authority of West Virginia Code Articles 7-1-3 and 7-1-3cc and consistent with West Virginia Code 24E-1-1 et seq., the Doddridge County Commission has officially named the following roads to assure uniform, non duplicative conversion of all roads to city style addressing.

State Secondary Route 20/6 off Morgans Run Road L.C. LANE

State Secondary Route 25/11 beginning off Meathouse Fork and proceeding to State Secondary Route 46/2 via a section of State Secondary Route 46.

DOUBLECAMP ROAD

State Secondary Route 32 beginning off McElroy Creek Road 6/11/2010



CASCARA ROAD

State Secondary Route 55/20 beginning off Big Battle Road and Proceeding to McElroy Creek Road. HONEYSUCKLE ROAD

A section of State Secondary Route 20 beginning off Riggins Run Road BEAN HOLLOW ROAD

A section of State Secondary Route 20 beginning off East Run Road. NARROW RUN ROAD

State Secondary Route 46/2 beginning off the Miletus Road. MEADOWVIEW ROAD

5/19/04 Doddridge County

The Doddridge County Addressing Coordinator presented the following road name recommendations to the Doddridge County Commission.

State Secondary Route 20/6 off Morgans Run Road.

L.C. LANE

State Secondary Route 25/11 beginning off Meathouse Fork and proceeding to State Secondary Route 46/2 via a section of State Secondary Route 46.

DOUBLECAMP ROAD

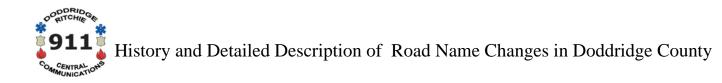
State Secondary Route 32 beginning off Big Battle Road and proceeding to McElroy Creek Road. CASCARA ROAD

State Secondary Route 55/20 Beginning off Riggins Run Road. HONEYSUCKLE ROAD

A section of State Secondary Route 20 beginning off East Run Road. NARROW RUN ROAD - TABLED FOR FURTHER RESEARCH

State Secondary Route 46/2 beginning off the Miletus Road. MEADOWVIEW ROAD

6/11/2010 41 of 46



The Doddridge County Commission has officially acted on Road Name recommendations presented for consideration by the Doddridge County Addressing Coordinator.

Under the authority of West Virginia Code Articles 7-1-3 and 7-1-3cc and consistent with West Virginia Code 24E-1-1 et seq., the Doddridge County Commission has officially named the following roads to assure uniform, non duplicative conversion of all roads to city style addressing.

State Secondary Route 11 beginning on the North side of US Rt. 50 and proceeding in a continuous loop including State Secondary Rt. 36, through Central Station to US Rt. 50 West CENTRAL STATION ROAD

A section of State Secondary Rt. 50/29 beginning at Tarklin Road and continuing east to its end. TOLL HOUSE LANE

State Secondary Rt. 50/49 Located off US Rt. 50 near Salem. ROSEMARY LANE

State Secondary Rt. 23/6 located off State Sec. Rt. 23, formerly Wiseman Run. GARLAND LANE

Old U.S. Rt. 50 from Ritchie County Line to US Rt. 50 in Greenwood. NORTHWEST TURNPIKE

State Secondary Route 15 beginning at Long Run and proceeding continuously including State Sec. Rt. 17 to the Harrison County Line.

GREENBRIER ROAD

A private Road off Rt. 18 South near Crystal Lake entrance. STRICKLING FARM ROAD

3/30/04 Doddridge County

6/11/2010 42 of 46



The Doddridge County Commission has officially acted on Road Name Recommendations presented for consideration by the Doddridge County Addressing Coordinator.

Under The Authority of West Virginia Code Articles 7-1-3 and 7-1-3cc and consistent with West Virginia Code 24E-1-1 et seq., the Doddridge County Commission has officially named the following roads to assure uniform, non duplicative conversion of all roads to city style addressing.

State Secondary Route 25/15 beginning off the Hog Hollow Road and proceeding to its termination. CAVE RUN

State Secondary Route 23/3 beginning off the Harmony Road and proceeding to its termination. HAYSTACK LANE

State Secondary Route 10/6 beginning at the McElroy Creek Road and proceeding to its termination at the Church

CHURCH HILL ROAD

State Secondary Route 5/10 beginning off Riggins Run Road and proceeding to its termination. SWITCHBACK ROAD

State Secondary Route 11/4 beginning off the Arnolds Creek Road and proceeding to its termination. PUNKIN CENTER ROAD

State Secondary Route 14 beginning off Nutter Fork Road and proceeding to the Flint Run Road. CANTON ROAD

A section of State Secondary Route 15 beginning off the Greenbrier Road near the Harrison County Line and proceeding in a loop and returning to the Greenbrier Road.

MILETUS ROAD

State Secondary Route 4/1 beginning off the Broad Run Road and proceeding to its termination. NURSES HOLLOW ROAD

State Secondary Route 50/12 beginning off the Antioch Road and proceeding to its termination. SULLIVAN LANE

State Secondary Route 12 beginning off Ralphs Run and proceeding to its termination. SWEENEY HOLLOW ROAD

State Secondary Route 16/1 beginning off Skelton Run and proceeding to the Harrison County Line, WALLACE ROAD

6/11/2010 43 of 46



Old US Rt. 50 beginning at the West Union City Limits and proceeding to US Rt. 50 near Morgans Run. SMITHTON ROAD

State Secondary Route 50/23 beginning off Waldo Run and proceeding to its termination. SISK LANE

State Secondary Route 11/6 beginning off Arnolds Creek Road and proceeding to its termination. WALTERS RUN

State Secondary Route 7/2 beginning off Big Battle Run and proceeding to its termination WALNUT CREEK ROAD

State Secondary Route 4/2 beginning off Broad Run and proceeding to its termination. BRUSHY CREEK ROAD

State Secondary Route 48/1 beginning off Big Isaac Road and proceeding to its termination. CHARLIE BROWN HOLLOW

State Secondary Route 5 beginning off McElroy Creek Road and proceeding to Flint Run Road. RIGGINS RUN

State Secondary Route 8/3 beginning off the Sycamore Fork Road and proceeding to its termination. WINDY PINES LANE

State Secondary Route 55/8 beginning off the McElroy Creek Road and proceeding to its termination. NAZARETH FARM ROAD

State Secondary Route 55/1 beginning off the McElroy Creek Road and proceeding to its termination (Formerly East Run)
SCHUTTE RUN ROAD

State Secondary Route 48 beginning off the Kincheloe Road and proceeding to its termination GLORY WAY ROAD

3/9/2004 - Doddridge County

6/11/2010 44 of 46



Three roads in Doddridge County have now been officially named by the Doddridge County Commission on 3/8/2004.

State Route 23 - McElroy Creek Road

State Route 18 from West Union north to the Tyler County line - Middle Island Road

State Route 18 from West Union south to the Gilmer County line - Diss DeBarr Road

2/3/04

An Addressing Committee has been formed for each county, to provide help with identifying possible new names for those roads which have conflicts.

The committee for Doddridge Co. includes David Sponaugle, Pat Heaster, Sherry Bonnell, and Roland Nicely.

The committee for Ritchie Co. includes David Scott, Ron Barniak, Eric Ashcraft, Bill Bayless, and "Shorty" Bumgardener.

12/30/03

Both Doddridge and Ritchie Counties are responding to legislation enacted by the State Legislature to establish city-style addresses throughout all of West Virginia for Enhanced 9-1-1 service. The service is titled Enhanced 9-1-1 because it will display the physical address of the caller on a computer screen at the call answering center. If the caller is hysterical, becomes unconscious, or is forced to hang up, the answering center will know exactly where to send help. Those callers who are unfamiliar with their location, such as out of state visitors, will also benefit.

To provide the exact location of a caller, each telephone number must be linked to a city-style address. A city style address is unique and clearly identifies where the property is located, such as 345 Pearl Street or

6/11/2010 45 of 46



1002 Brushy Road. A rural route mailing address, such as RR1 Box 200, is not considered a city style address.

Creating city style addresses requires naming all roads with a unique name and assigning numbers consistently to all properties. Once the road names and property numbers are assigned and adopted by the community and county, the new city style addresses will be used primarily for 9-1-1 services. The US Postal Service, utilities, delivery services, and others will also use these addresses.

Recently, both counties assigned Terrance Snodgrass as the Addressing Coordinator to work with the state to create city style addresses recommended for 9-1-1 service. The Coordinator will be holding public meetings and contacting residents to seek input during the addressing process. Citizen suggestions will specifically be sought in the renaming of roads, to eliminate duplicate or similar-sounding road names, and to name all public roads that are currently unnamed.

Currently, as a first step in the addressing project, the Addressing Coordinator is seeking citizen input in naming those roads in both counties that are not named. The list below is provided to identify those roads in Doddridge County needing named, and input is desired, from anyone having a suggestion. Roads must have a beginning and ending point and cannot follow another road with a different name. Therefore many county and state routes must be blocked as they meet or intersect with another previously named street or road.

- * US. Rt. 50 from Harrison County Line to Ritchie County Line
- * Rt. 18 from Tyler County Line to West Union City Limits
- * Rt. 18 from West Union City Limits to Gilmer County Line
- * Rt. 23 from Harrison County Line to Tyler County Line

6/11/2010 46 of 46